





Flintshire County Council, County Hall, Mold, Flintshire, CH7 6NF.

Chief Officer: Mr Andrew Farrow

Legend



Planning Application Site



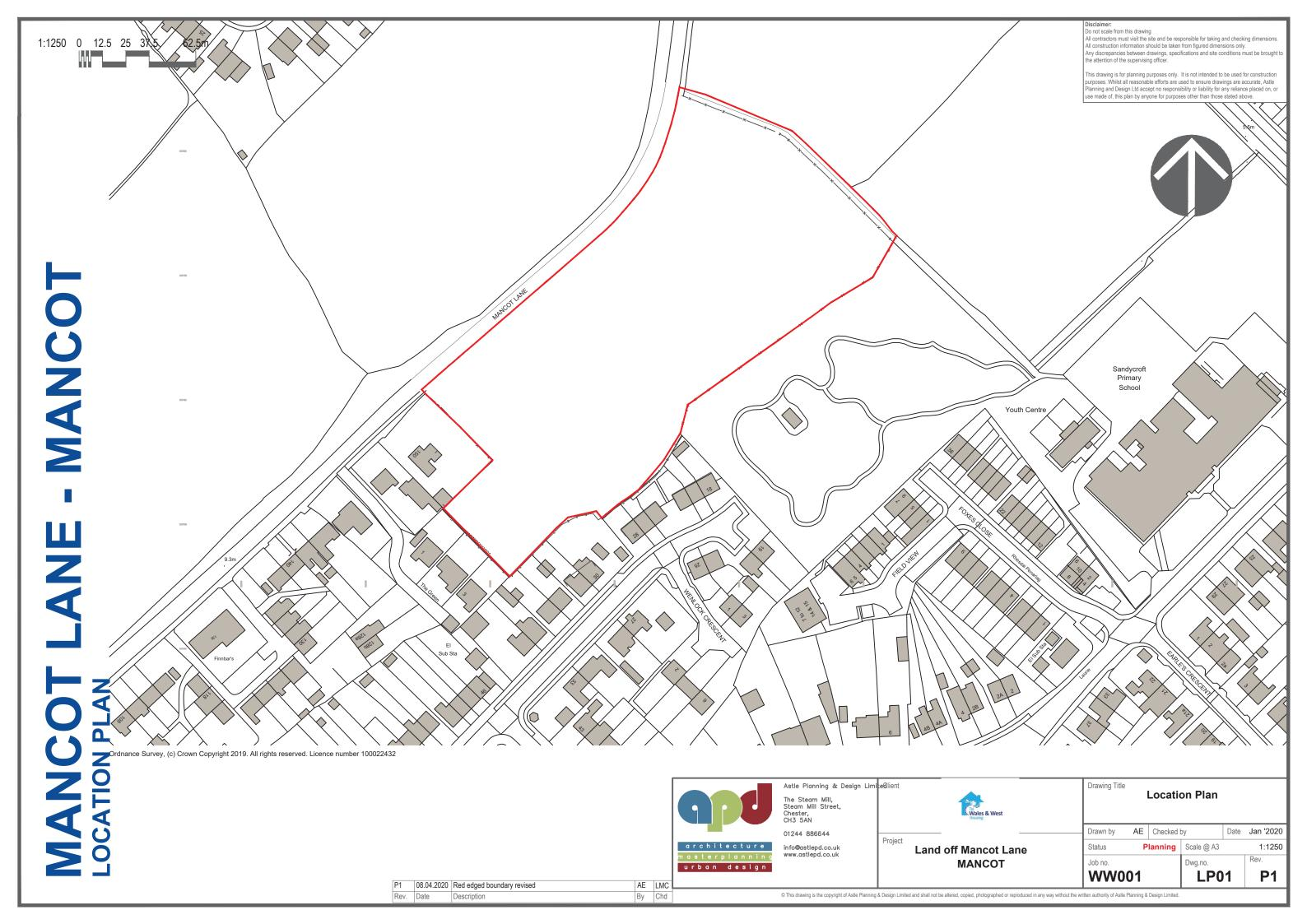
Adopted Flintshire Unitary Development Plan Settlement Boundary

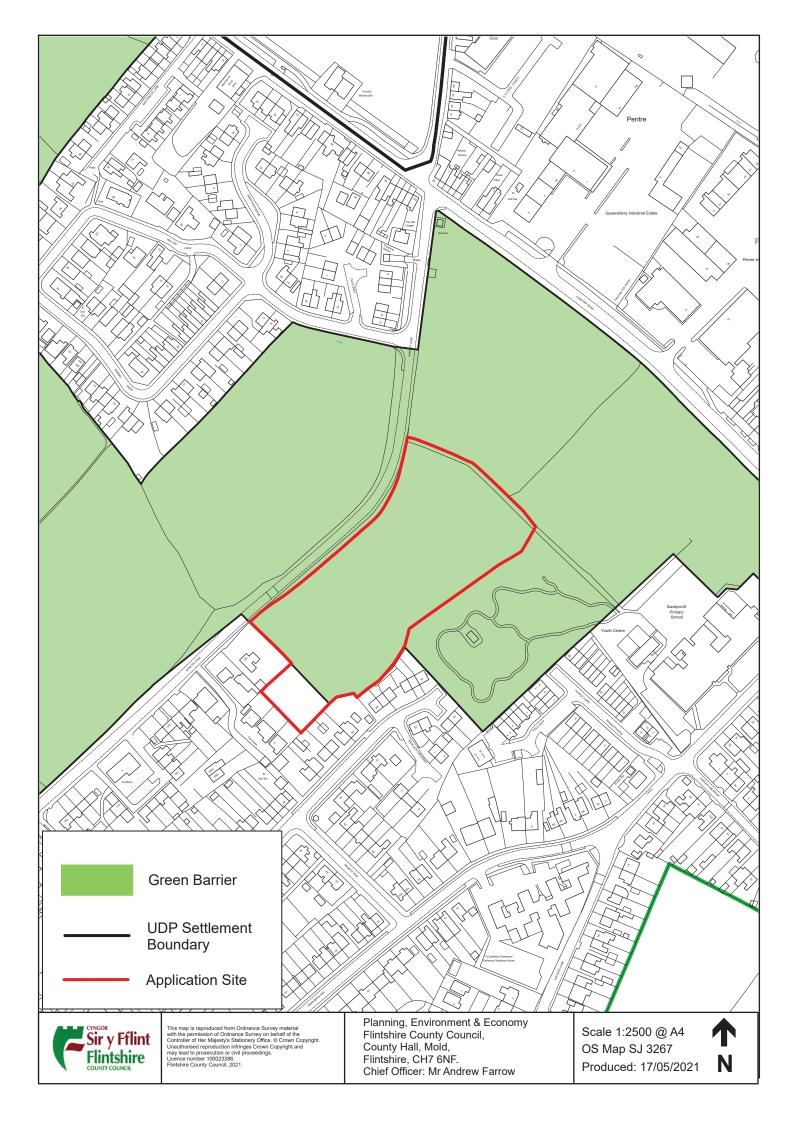
This plan is based on Ordnance Survey Material with the permission of the Controller of Her Majesty's Stationery Office. © Crown Copyright. Unauthorised reproduction infringes Crown Copyright and may lead to prosecution or civil proceedings. Licence number: 100023386.
Flintshire County Council, 2021.

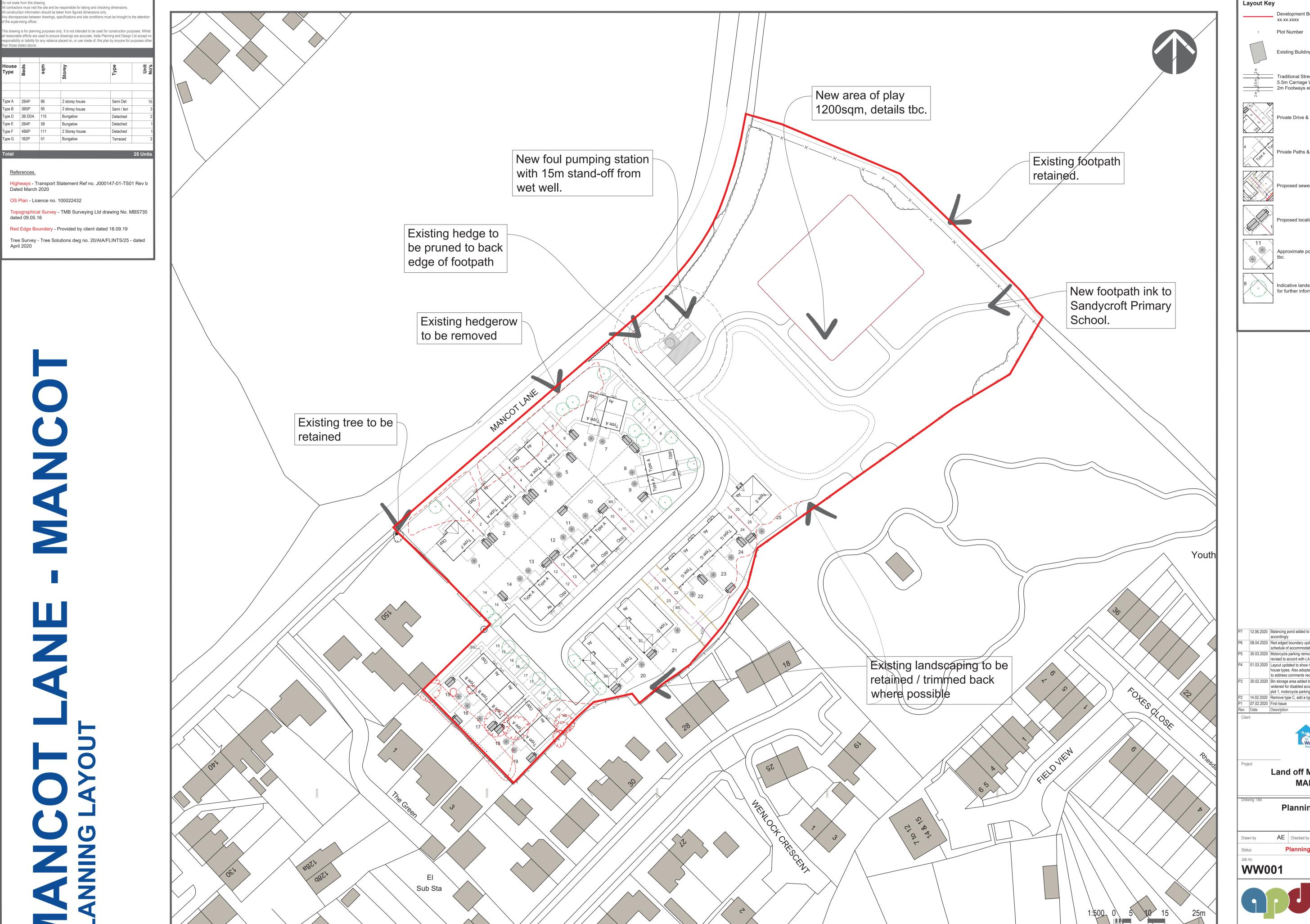
Map Scale 1:1250


SJ 3267 OS Map ref

61790 Planning Application









LANDOFF MANCOT

HOUSETYPE RANGE

DETAILED PLANNING APPLICATION

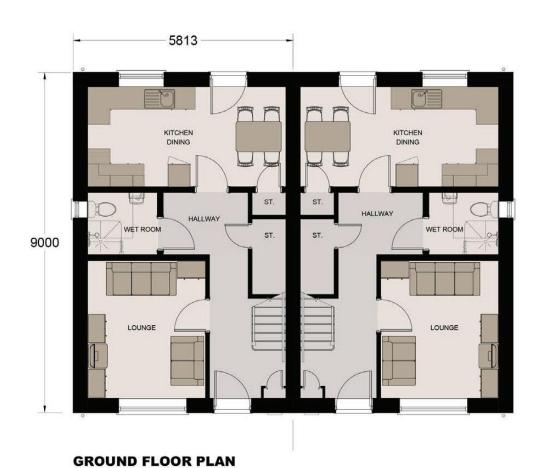
June 2020 - ALL DRAWINGS 1:100

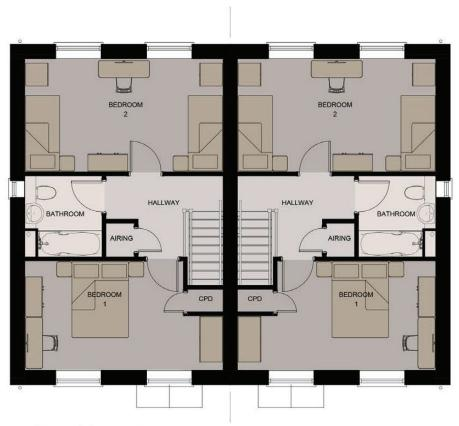




TYPE A - 2B4P





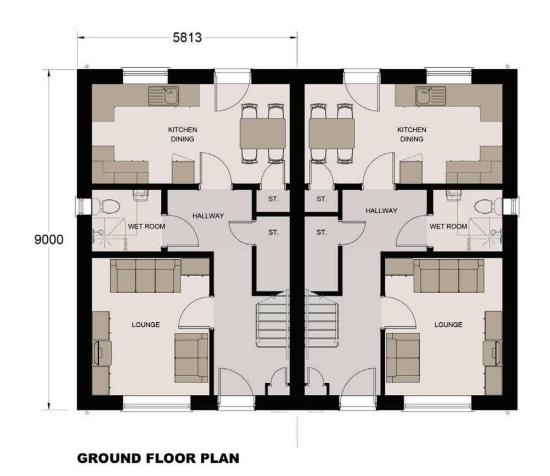


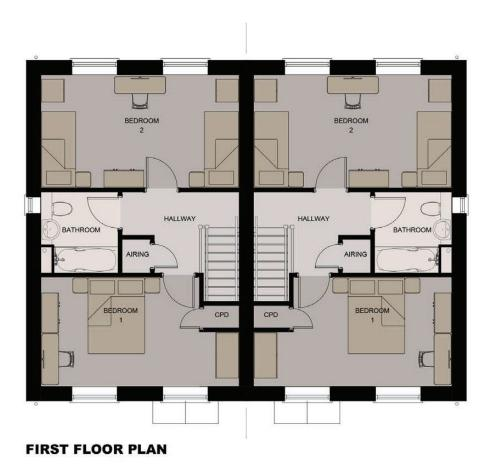
FIRST FLOOR PLAN

1:100 0 <u>1 2 3</u> 5m

TYPE A - 2B4P



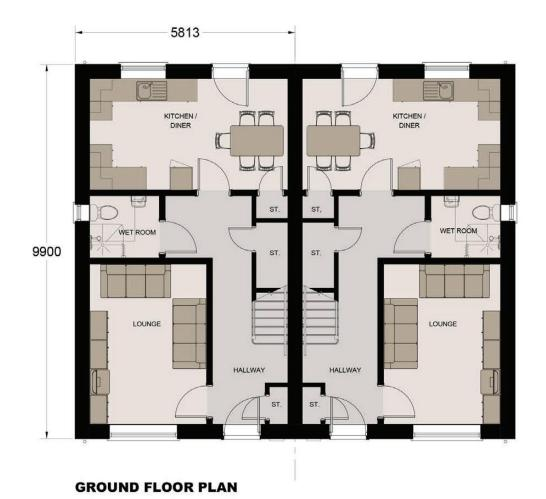


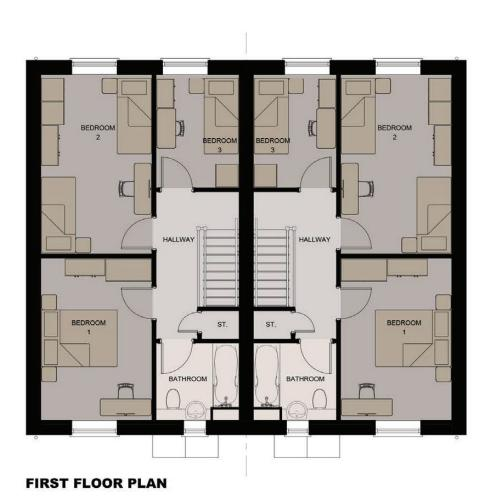




TYPE B - 3B5P







1:100 0 1 2 3 5m

TYPE D - 3B DDA



TYPE E - 2B4P







TYPE F - 4B6P



FIRST FLOOR PLAN



GROUND FLOOR PLAN



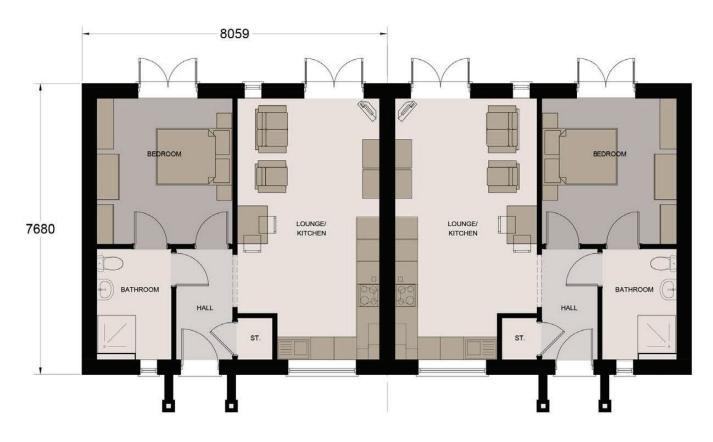
FRONT ELEVATION



REAR ELEVATION SIDE ELEVATION

TYPE G - 1B2P







GROUND FLOOR PLAN

LAND OFF MANCOT LANE, MANCOT

INDICATIVE STREET SCENE SECTIONS

